

UNIVERSITY OF CAMBRIDGE INTERNATIONAL EXAMINATIONS General Certificate of Education Advanced Subsidiary Level and Advanced Level

#### **GEOGRAPHY**

Paper 1 Core Geography INSERT

9696/12 **October/November 2009** 

3 hours

#### **READ THESE INSTRUCTIONS FIRST**

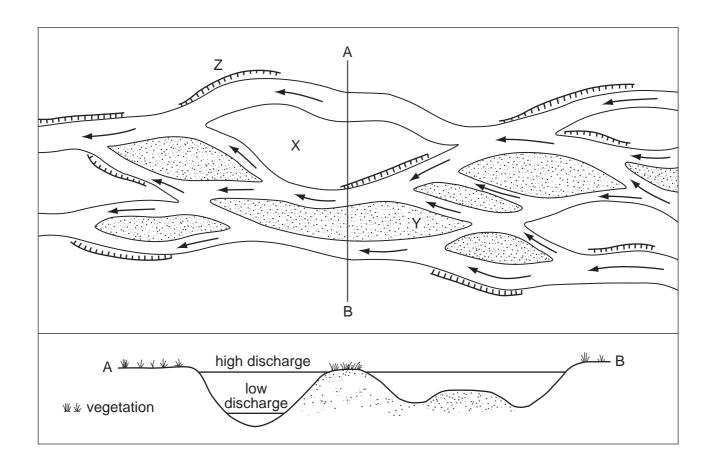
This Insert contains the Table and all the Figures referred to in the questions.

This document consists of 6 printed pages and 2 blank pages.



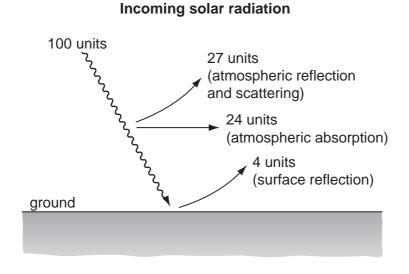
# Fig. 1 for Question 1

#### Plan view and cross section of a river channel



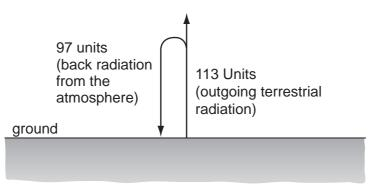
# Figs 2A and 2B for Question 2







## Outgoing terrestrial (earth) radiation



# Table 1 for Question 3

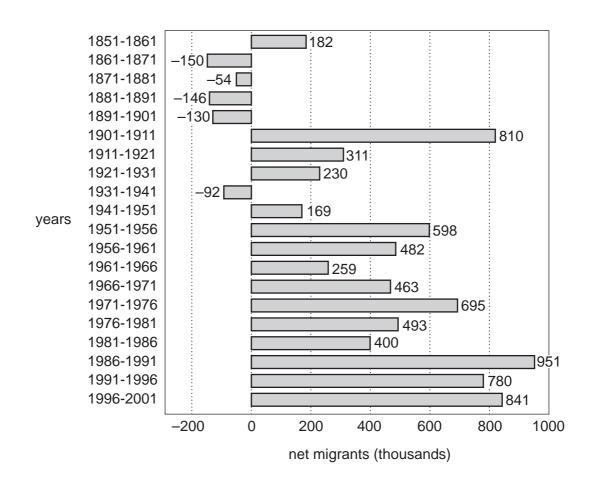
## Estimated\* maternal mortality, 2000

region	maternal mortality rate (maternal deaths per 100 000 live births)	total maternal deaths in year	woman's lifetime risk of maternal death
World	400	529 500	1 in 74
MEDCs	20	2500	1 in 2800
LEDCs	440	527 000	1 in 64
North Africa	130	4600	1 in 210
Sub-Saharan Africa	920	247 000	1 in 16
South-east Asia	210	25 000	1 in 140
East Asia	55	11 000	1 in 840
South America and the Caribbean	190	22 000	1 in 160

\* estimates developed by WHO, UNICEF and UNFPA

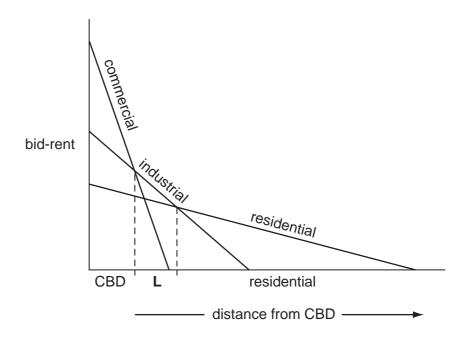
#### Fig. 3 for Question 4

#### Canada, net migration, 1851-2001



# Fig. 4 for Question 5

### Bid-rent diagram for an urban area



# 7

## **BLANK PAGE**

### **BLANK PAGE**

Permission to reproduce items where third-party owned material protected by copyright is included has been sought and cleared where possible. Every reasonable effort has been made by the publisher (UCLES) to trace copyright holders, but if any items requiring clearance have unwittingly been included, the publisher will be pleased to make amends at the earliest possible opportunity.

University of Cambridge International Examinations is part of he Cambridge Assessment Group. Cambridge Assessment is the brand name of University of Cambridge Local Examinations Syndicate (UCLES), which is itself a department of the University of Cambridge.